

The Town of Carleton Place

Transportation Master Plan







Public Information Centre #1 June 17, 2021 6:00pm – 8:00pm Virtual Meeting





Introduction

Welcome!

We appreciate your participation in the first Public Information Centre for the Carleton Place Transportation Master Plan!

We want to hear from you! Please help shape the future of transportation in Carleton Place by:

- Asking us a question
- Submitting a comment
- Visiting the TMP webpage at: carletonplace.ca

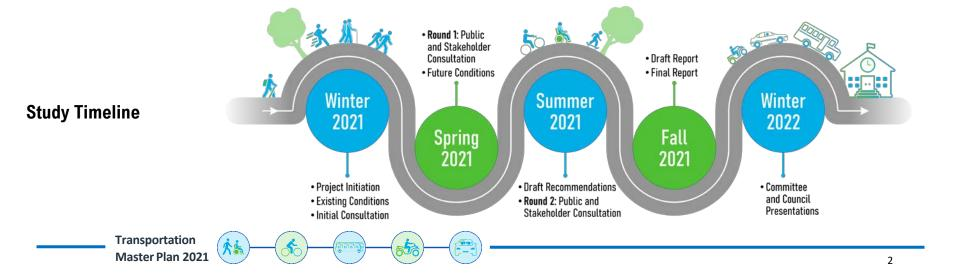
Key questions and discussion points are on the display panels, identified with the following icon:

Event Objectives

- Introduce the study
- Share the draft vision and objectives of the study
- Share the draft long-term network strengthening plans
- Help begin to answer the question:



What should Carleton Place's future transportation system look like?





Study Background

What is a Transportation Master Plan?

The Transportation Master Plan (TMP) is the Town's blueprint for planning, developing and operating its transportation system over the next 20 years.

The TMP will identify policies and infrastructure investments to meet the needs of all modes of transportation including walking, cycling, transit, trucks and general traffic. The TMP will develop a practical and affordable plan to meet the needs of the Town's existing and future residents. An implementation plan will identify short-, medium- and long-term initiatives and projects.

Municipal Class EA Process

The Transportation Master Plan is being conducted in accordance with the requirements of Phases 1 and 2 of the Municipal Class Environmental Assessment process (following "Approach #1") under the Environmental Assessment Act.

The Class Environmental Assessment process provides a transparent approach to planning and building municipal infrastructure which includes public and stakeholder participation throughout.



Source: City of Thorold TMP (2019)



Study Context

Why does Carleton Place need a TMP?

The Town has been experiencing significant growth in recent years. The County projects the Town's population will nearly double (from approximately 11k to over 20k) within the next two decades.

The TMP will enable the Town to effectively accommodate planned growth and coordinate the development of transportation networks, policies and programs.

The TMP provides the unique opportunity for proactive thinking, anticipating community needs, and preparing for emerging trends in transportation solutions, such as "Complete Streets" and a system that is inclusive and accessible to a broad spectrum of our society.

Relationship to Other Policies

The TMP considers existing provincial, regional, and municipal policies and plans, including the Town's Official Plan which is also being updated.

The TMP will focus on the needs and opportunities at the Town level, while broadly adhering to the direction in the Lanark County TMP.



"Complete Streets" are streets that are planned, designed, constructed, operated and maintained with consideration given to all modes of transportation.





Vision and Objectives

Draft Vision

"The Town of Carleton Place will strive to create an inclusive and barrier-free multi-modal transportation system. The transportation system will move people and goods safely, sustainably, and efficiently while maintaining the values of a growing, vibrant, heritage-rich and healthy community."

Draft Objectives

To support the vision, the following TMP Objectives were developed:



Ensure an Inclusive and Accessible/Barrier free environment for all users regardless of age, physical ability, and financial means.



Develop a multi-modal network that emphasizes sustainable travel modes in an effort to reduce pollution, enhance quality of life through active living, while reducing dependency on the automobile.



Improve road safety, especially to the most vulnerable groups.



5

6

Improve connectivity within the Town, overcome barriers between communities and amenities.



Implement the plan in a fiscally sustainable and accountable manner.



Multi-modal refers to the availability of multiple

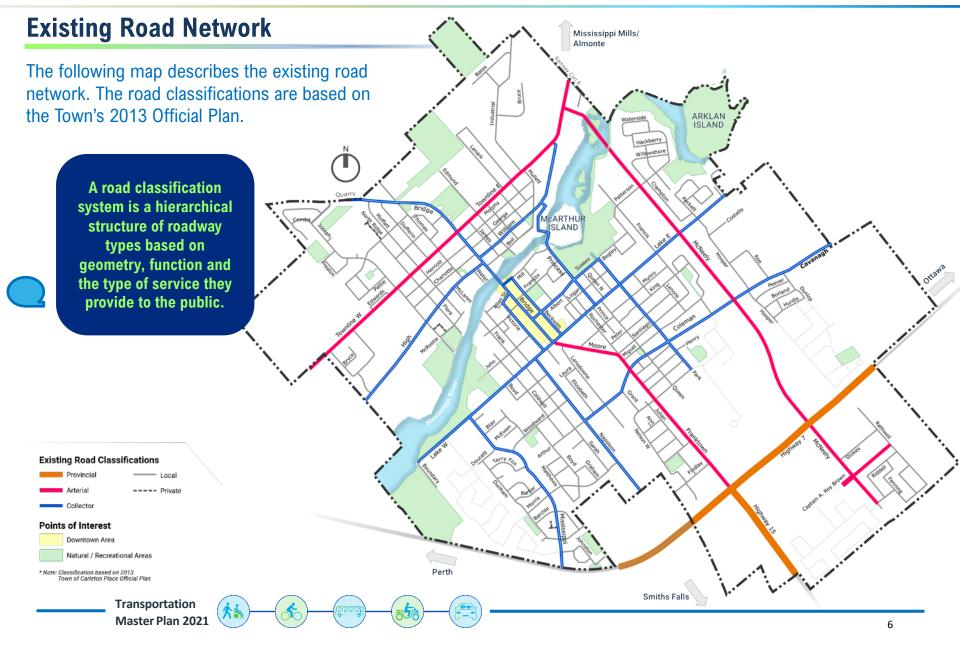
modes (driving, transit, cycling, walking, etc.)

within the transportation system.

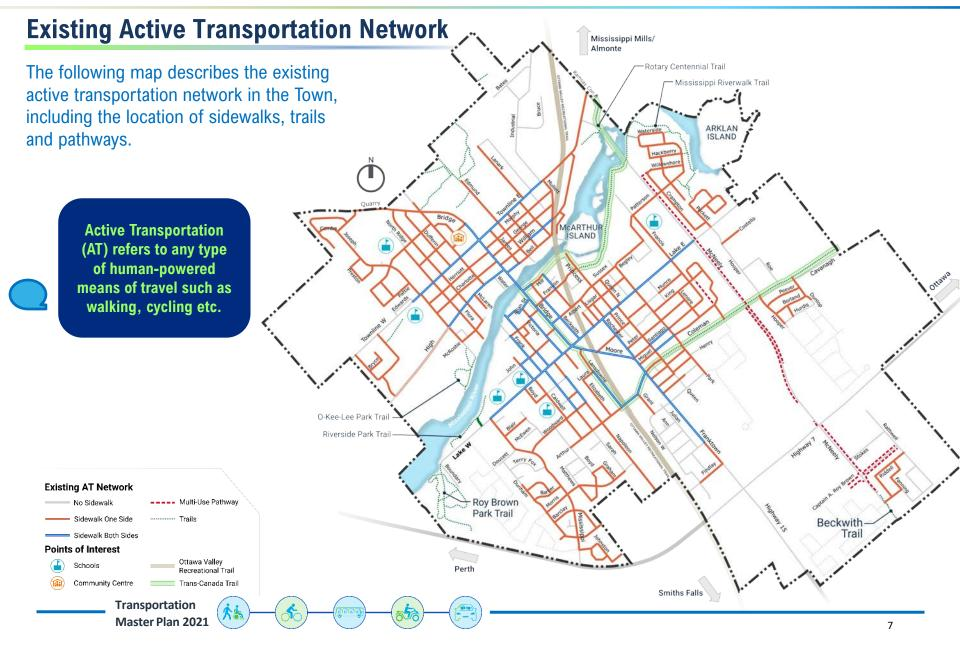
Are we missing any key objectives or directions? Is there anything you would change?











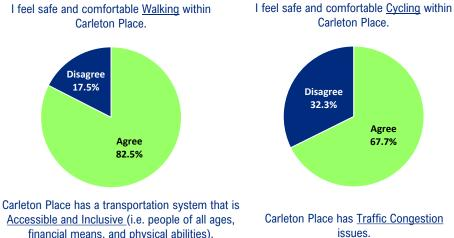


Agree 67.7%

Early Community and Stakeholder Feedback

What have we heard?

Consultation began with an Online Community Survey and an Interactive Mapping Tool, whereby feedback was welcomed from Jan 8, 2021, to Feb 1, 2021. Over 300 respondents provided feedback!



Accessible and Inclusive (i.e. people of all ages, financial means, and physical abilities).



Transportation Topics of Highest Public Interest

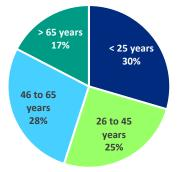




Forecasts and Trends

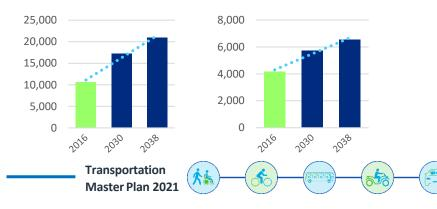
Who lives in Carleton Place?

 Carleton Place has a balanced age distribution – younger, middle aged, and elderly age groups have different travel needs and challenges, which highlights the importance of inclusivity in this study.



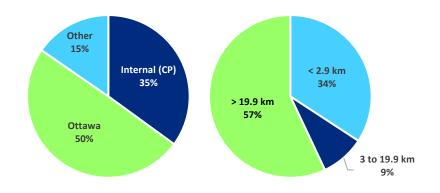
How is Carleton Place growing? [2016 to 2038]

- Population is expected to grow by 98%
- Employment is expected to grow by 57%



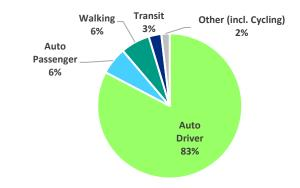
Where do residents work?

- 35% of employed Carleton Place residents also work in Carleton Place; 50% work in Ottawa
- Commuter trips are either short (<3km) or long (>20km)



How are residents travelling to work?

• Most residents drive to work (83%)



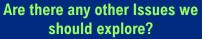


Issues & Opportunities

The following specific issues/challenges related to transportation were heard during the early consultations and discussions with Town staff.

Theme	Issue
Pedestrian	 Network gaps Poor lighting and conflicts (snow, poles etc.) Courtesy Crossings a false sense of security Walkability to Town destinations for existing and future development
Cyclists	 Network gaps Difficulty getting to trail systems Lack of "shared" space on streets
Safety	 Accessibility concerns Crossing Highway 7 and the OVRT Vehicle speeding and stop sign infractions
Traffic	 Congestion on major streets and intersections Mississippi River bridge crossing capacity Infrastructure falling behind development
Transit	 Need more affordable alternatives to personal vehicles, Uber and taxis Considerations for elderly/retirees
Parking	 Constrained road space in residential subdivisions Winter control practices Bylaw enforcement for illegal parking
	Transportation Master Plan 2021









Meeting Future Needs

The Challenges of Growth

- Connecting new communities to the street and active transportation networks.
- Planning for active transportation infrastructure (multi-use pathways, sidewalks, trails) within new developments.
- Maintaining adequate vehicular mobility.

Pedestrian and Cycling Networks

- Connect and integrate sidewalks, MUPs, and trails.
- Build out the pedestrian network with age friendly and accessible design standards.
- Provide safe and efficient cycling connections between key destinations.
- Develop a connected network of cycling facilities to promote sustainable travel choices.

Shared







Transit

• Explore opportunities to improve existing transit service (Ride the LT) in the Town and to adjacent municipalities.

Transportation Master Plan 2021

The Complete Streets Approach

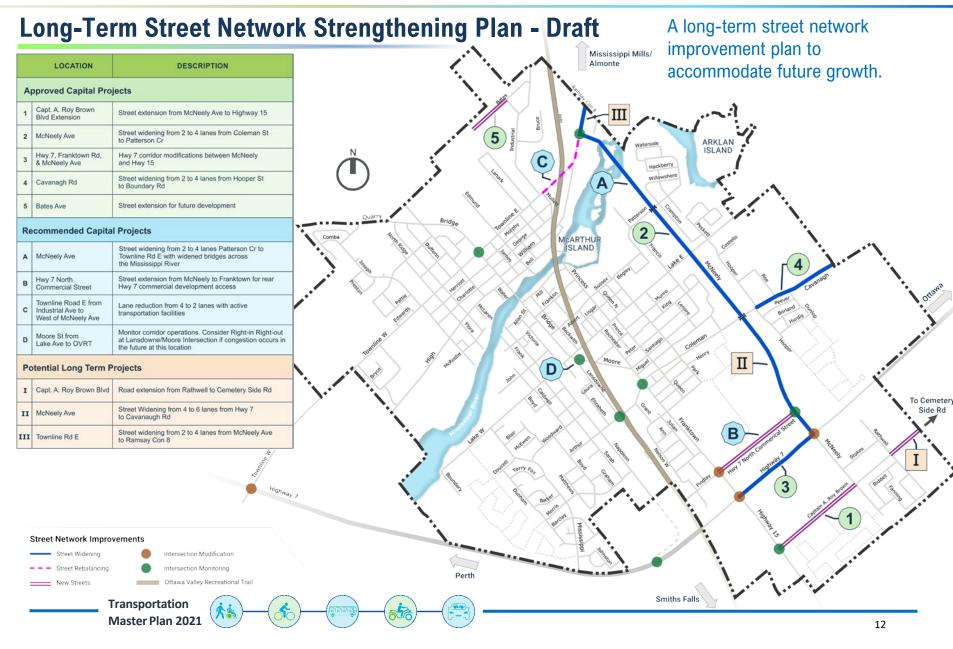
Complete Streets are road corridors that are designed, operated and maintained to consider all modes of travel more equitably and efficiently. Elements of a Complete Street can be prioritized based on the context of each specific corridor and its intended users and function.

- For Pedestrians: Sidewalks or paths, accessible crossings with appropriate markings, curb cuts and tactile indicators.
- **For Cyclists**: Cycling facilities suitable for the context, bicycle parking, intersection crossing markings.
- For Transit Users: Accessible transit stops, shelters or benches, sidewalk access to transit stops.
- For Motorists: Travel lanes, turn lanes, parking and loading areas.

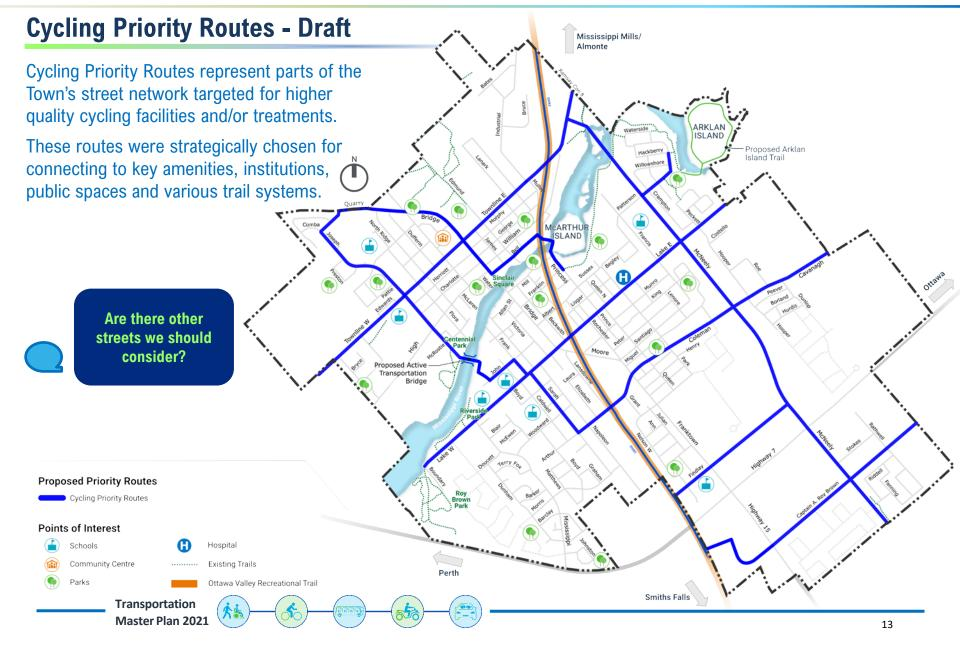


Source: City of Ottawa – Designing Neighbourhood Collector Streets (2019)

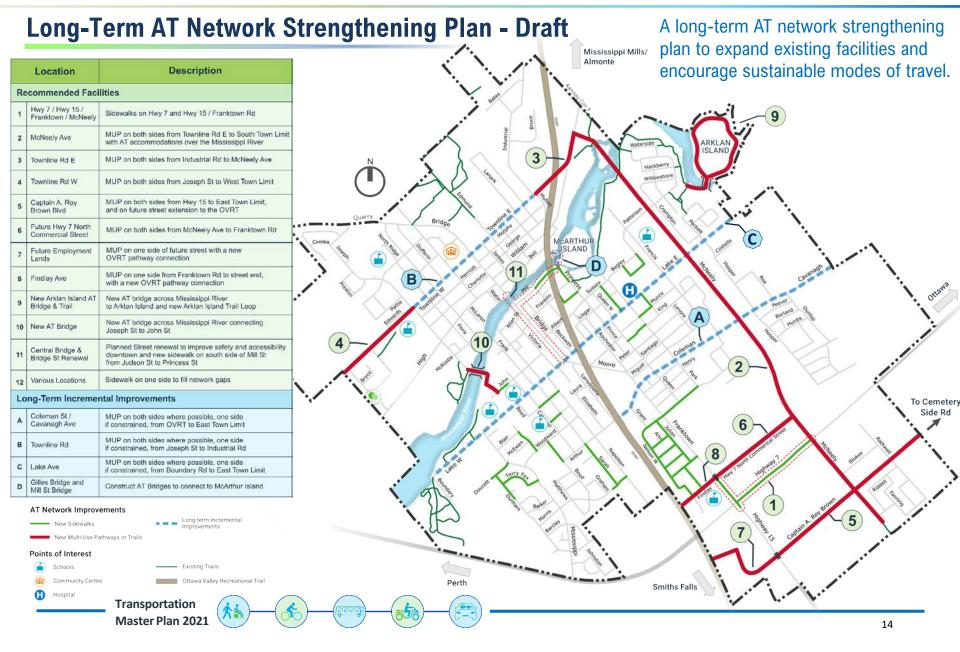




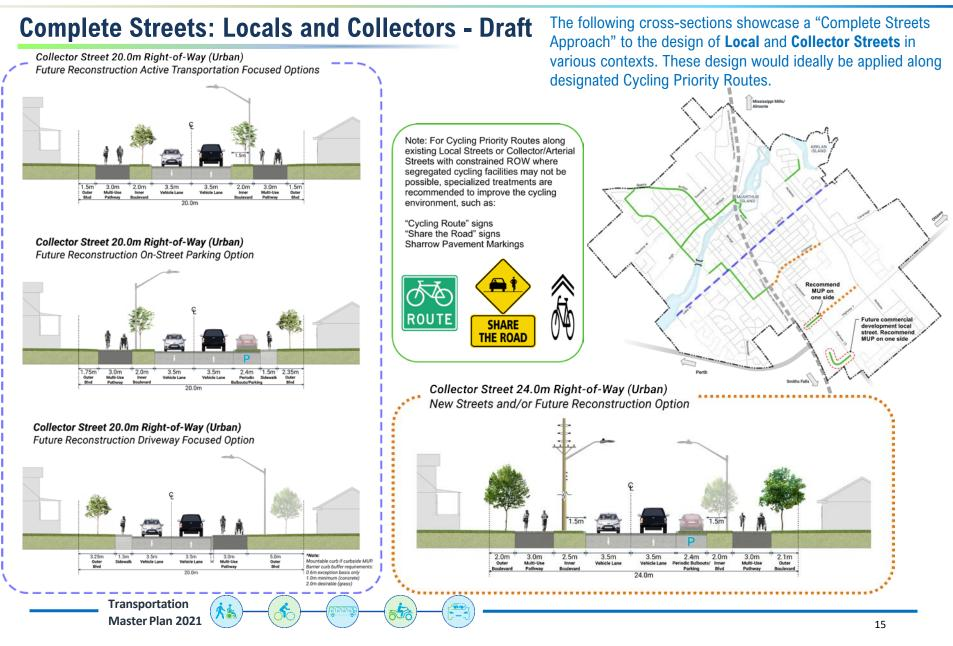




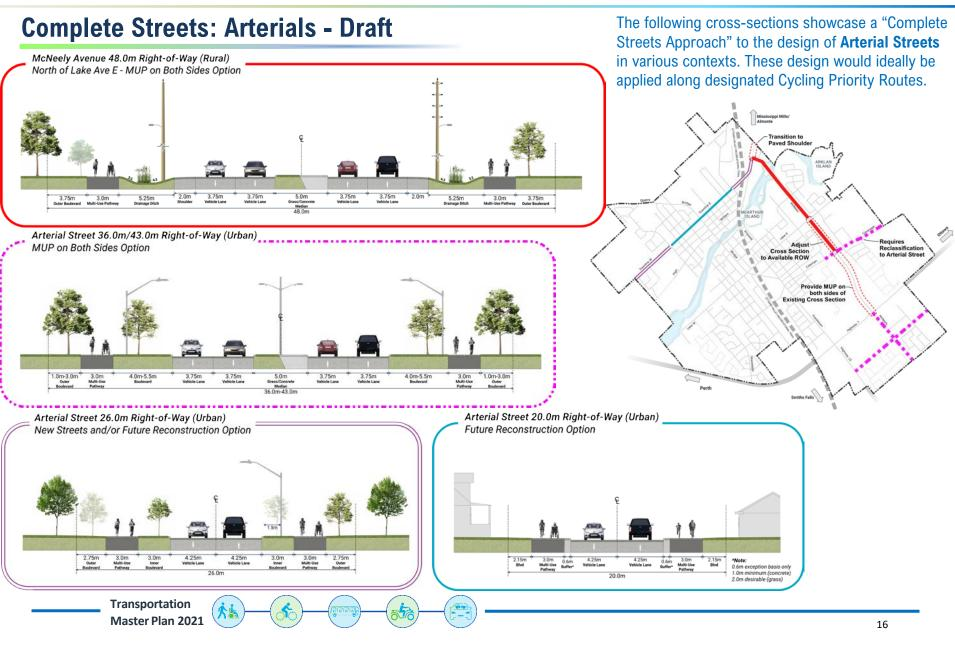














Next Steps

THANK YOU FOR PARTICIPATING!!

What is next for the TMP? The study team will:



Summarize and review input received.

Finalize the TMP's vision and objectives.

Refine the network strengthening plans.

Present the remaining draft recommendations and strategies at the final Public Information Centre in early September.

Stay Connected!



Visit us online at:

https://carletonplace.ca/transportation-master-plan.php



Contact the TMP Project Managers to provide us with your thoughts!

Guy Bourgon, P.Eng. Director of Public Works Town of Carleton Place Email: gbourgon@carletonplace.ca Ron Clarke, MCIP, RPP Vice President, Ottawa Parsons Inc.

Email: cptmp.parsons@parsons.com